(LI)))

and a

Historic Mine Communities Tour

CEDA

How did we get started?

- Community Brainstorm sessions within Itasca County created the idea to help drive additional traffic to communities while displaying communities story "history" and utilizing untapped resources "mine pits".
- Looking for ways to provide a no cost, informative, family friendly or independent way to discover the area through an interactive user experience.
- We believe the idea is a positive regional driver to communities, history, and economic development.
- Collaborating with multiple organizations to bring this idea to life.



- Charlie Moore ARDC
- O Ardy Nurmi-Wilberg Club Mesabi & Great River Energy Mesabi Trail Tour

CEDA

Goals and Products

- Help market and promote the mine areas to attract new visitors in NE Minnesota.
- Provided an interactive way to explore and learn about the active, inactive, and reclaimed mine areas
- The goal is to generate a positive economic impact through travel and tourism while highlighting interesting geological sites that contain history and culture of the NE Minnesota area.
- Highlight interesting things to do, trails to explore, and showcase businesses/amenities near the identified areas.
- New photo and video assets were created, and these can be used by all project funders and partnering communities to help attract new visitors.

Communities Impacted - 30

- Crosby
- O Ironton
- O Cuyuna
- O Cohasset Tioga
- O Arbo Township
- O Grand Rapids
- Coleraine Mt.Itasca & Longyear Park
- o Bovey Canistio
- Taconite
- O Marble

O Calumet - Hill Annex

CEDA

- O Nashwauk LaRue & Hawkins
- Keewatin O'Brien & Keetac
- O Hibbing Hull Rust
- Chisholm Discovery Center & Bruce Mine
- O Buhl Stubler Pit
- O Mountain Iron -Locomotive Park
- Virginia FinnTown, Bridge View, Tom Rukovina Memorial Bridge
- o Eveleth Leonidas Overlook
- o Gilbert Lake Ore-Be-Gone

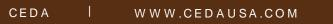
- O Biwabik Giants Ridge/ Mine Lake
- O Aurora St James Mine Lake
- O Hoyt Lakes Skibo & Longyear Drill Site
- O Great Scott Township/Kinney Kinney Lake
- o Ely Pioneer Mine
- Tower
- O Soudan Soudan Underground Mine
- O Silver Bay
- O Babbitt North Shore Mine
- White Township

Where is the project today?

- Historical Narratives complete
- Historical Images collected
- Updated Video and Images created

CEDA

 Interactive Map is in the final stages with hopes to launch mid Fall 2024

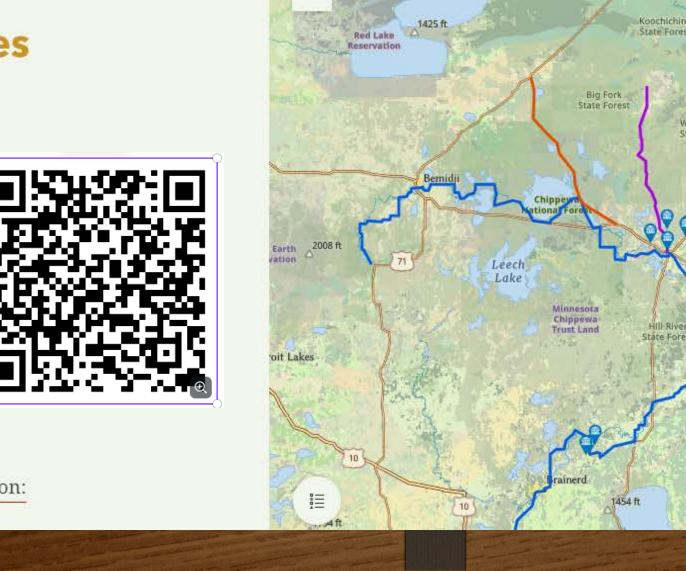


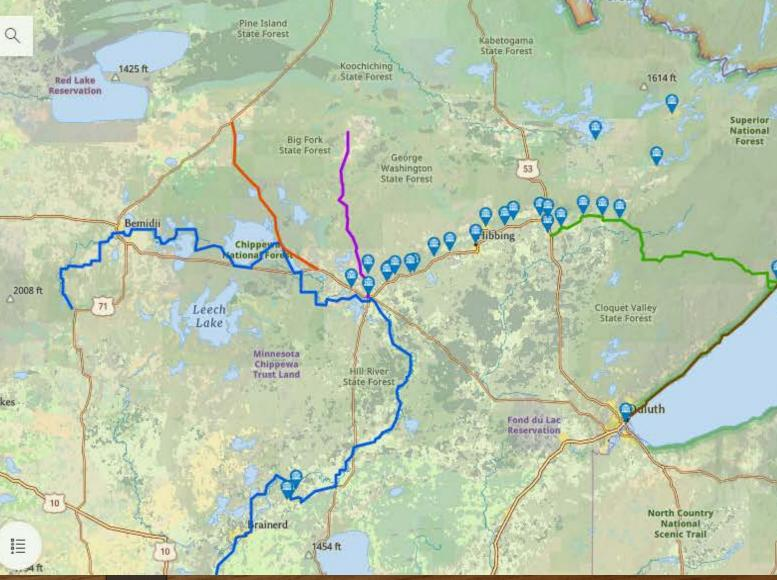
Cuyuna Range Cities

The Ranges - Overview

Mesabi Range Cities

Vermilion Range Cities Silver Bay





The Ranges

General Overview

Cuyuna

Cities:

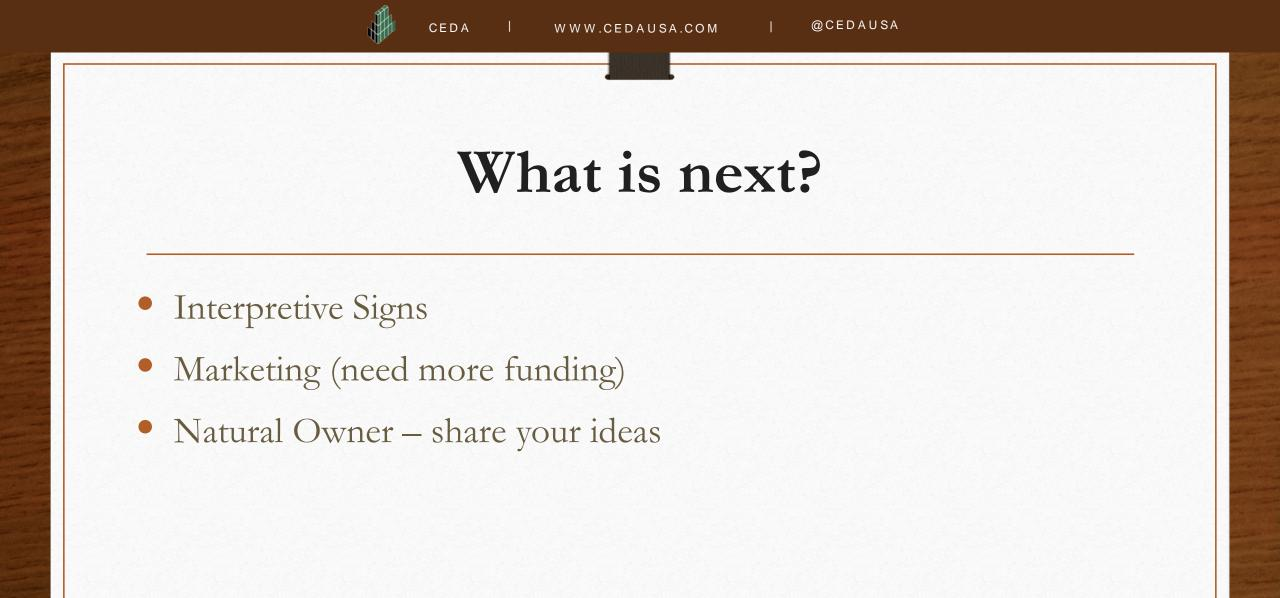
Reclamation:

Attractions:

Mesabi

Cities:

Mines and Reclamation:





Natural Owner of Project

• What Our Commitment is Going Forward?

• VGR and CEDA are committed to filling the deficit that remain

CEDA

- Help move the project forward and assist with marketing coordination of the project.
- Continued Commitment of VGR, CEDA & IRTB
 - Continued Communication, supportive resources, and outreach.
- Commitment from Natural Owner:
 - Act as Fiscal Agent for the project.
 - Continue to guide and drive the project
 - Map Maintenance
 - Oversee marketing and web hosting.

WWW.CEDAUSA.COM

CEDA

Draft Budget

Item	Vendor	Cost
ESRI Mapping	ARDC	\$2,500
Videography/Photography	Screen Door Productions	\$61,500
Misc. video	Models/ Misc.	\$1,793.35
Historical Narratives	Desiree Gerber	\$15,000
Interpretive Signage	TBD	\$95,000
Marketing & Print	TBD	\$130,000
Google Mapping	ARDC	<u>In Kind</u>
Est. Total (phase 1)		\$305,793.35
Way Finding Signs (phase 2)	MN DOT	\$94,500
Project total:		\$400,293.35

